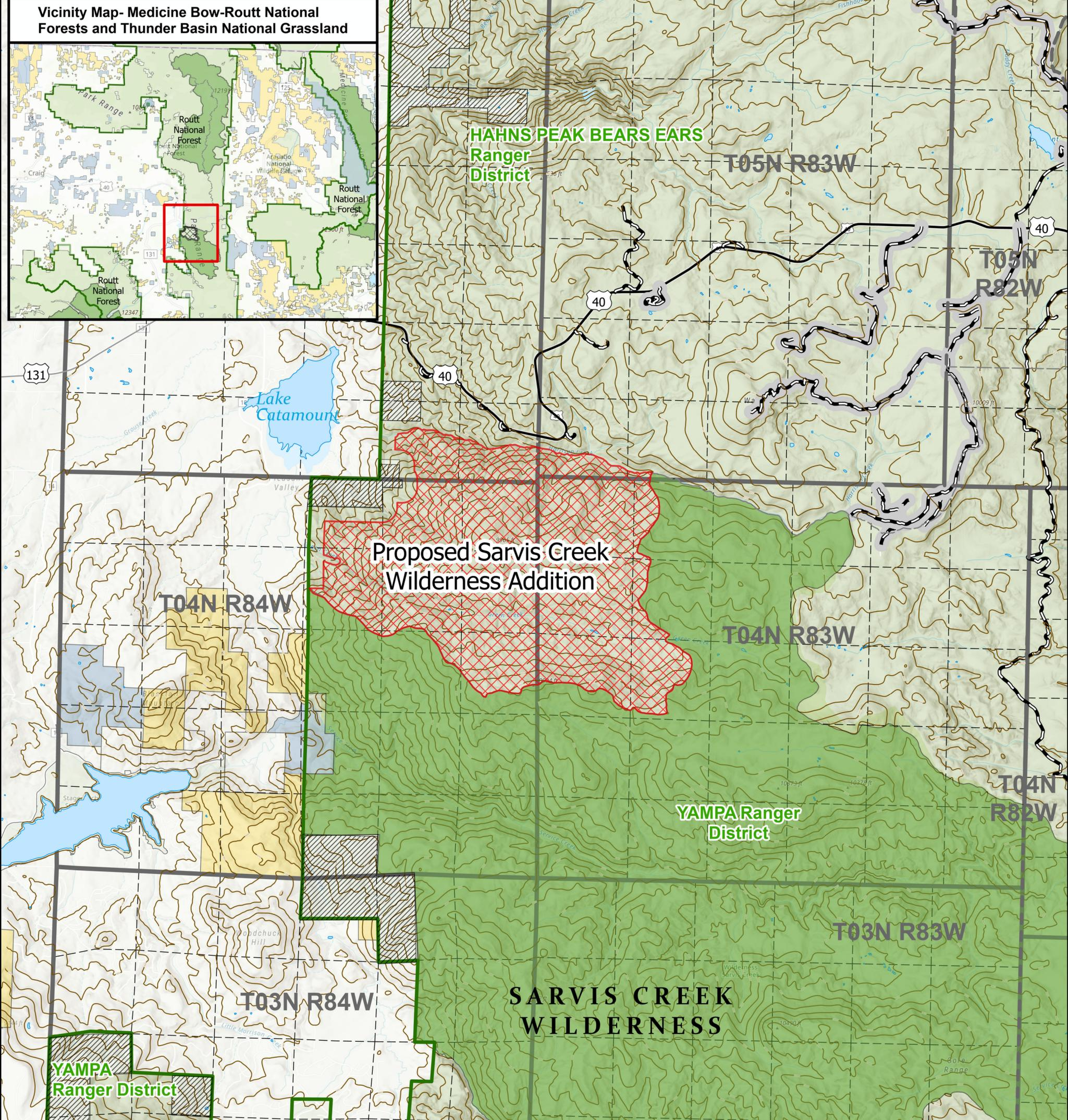
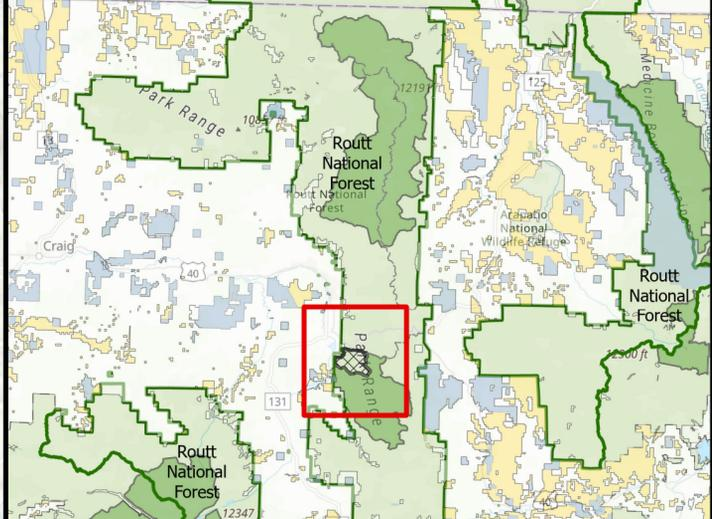


Vicinity Map- Medicine Bow-Routt National Forests and Thunder Basin National Grassland




References
 Map prepared by the U.S. Forest Service, Region 2, at the request of Sen. Hickenlooper and Rep. Neguse, Colorado. Proposed boundaries are general representations and do not represent legal boundary descriptions. Boundary Source: Sen. Hickenlooper and Rep. Neguse, Colorado.
 Map Scale: 1:50,000 (when printed at 18"x24")
 Map Coordinates: NAD83, UTM, Zone 13N.
 Acres calculated in geodesic/international acres.

Disclaimer
 Creation of this map does not indicate USDA support of this proposal. This represents USDA technical assistance only. These documents remain congressional records in their entirety, even after the completion of the proposed map, and are not USDA records under the Freedom of Information Act (FOIA) or any other law. If USDA receives any request or demand for access to these records under the FOIA or any other authority, USDA will immediately notify the Committee and will respond to the request or demand based upon the understanding that these are congressional, not USDA, records.



- ▬ Proposed Sarvis Creek Wilderness Addition
- ▬ Sarvis Creek Wilderness
- ▬ Forest/Grassland Boundary
- District Boundary
- Basic Ownership
- USDA Forest Service
- BLM
- State
- Private
- Private Inholding
- Roads USFS**
- 1 Roads Open to All Vehicles, Yearlong
- 2 Roads Open to All Vehicles, Seasonal
- 3 Roads Open to Highway Legal Vehicles Only, Yearlong
- 4 Roads Open to Highway Legal Vehicles Only, Seasonal
- 11 Special Designation, Yearlong
- 12 Special Designation, Seasonal
- 13 Interstate
- 14 State or US Highway
- 15 Other Public Roads
- Roads (other)**
- Interstate Highway
- US Highway
- State Highway



Map Creation Date: 02/26/2024

Sarvis Creek Wilderness Addition Proposal
Legislative Map
Sarvis Creek Wilderness Addition Proposal - 6,817 acres Routt National Forest Routt County, Colorado
<div style="display: flex; justify-content: space-between; align-items: center;"> <div style="text-align: center;"> <p>U.S. Forest Service - (Rocky Mountain Region 2) Medicine Bow-Routt National Forests and Thunder Basin National Grassland U.S. Congressional District 2, Colorado</p> </div> </div>
Sen. Hickenlooper and Rep. Neguse